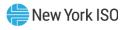


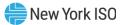
# **2022 Transmission Security Limit** (TSL) Report For Use in Identifying the TSLs for LCRs

A Report by the New York Independent System Operator



# **Table of Contents**

DDUCTION	INTR
M REPRESENTATION AND BASE STUDY ASSUMPTIONS	SYST
Analysis Tool and System Representation4	
Locality Interface Definition Assumptions	
Base Case Study Modeling Assumptions5	
/ARY OF RESULTS – THERMAL TRANSFER LIMIT ANALYSIS	รบเง
TABLE 1 – Zone K Locality Limit7	
TABLE 2 – G-J Locality Limit7	
TABLE 3 – Zone J Locality Limit7	
TABLE 4 – Comparison of 2022 & 2021 Locality Limits7	
NDIX A – TSL INTERFACE DEFINITIONS	APP



## Introduction

In support of the NYISO's administration of its Installed Capacity (ICAP) market and pursuant to Section 5.11.4 of the Market Services Tariff, the NYISO annually determines transmission security limits (TSLs) that are used to establish Locational Minimum Installed Capacity Requirements (LCRs). The TSLs are used in the determination of the Capability Year LCRs for the ICAP Localities (*i.e.*, G-J Locality, Zone J, and Zone K).<sup>1</sup> They act as hard limits when establishing the LCRs for each Locality. This report documents transmission capability inputs that the NYISO will use to determine the TSLs.

The transmission interfaces for each of the three Localities are defined for the purposes of determining the transmission security limits. Each transmission interface is represented by specific transmission elements as shown in Appendix A.

The transmission security limits for the G-J and Zone K Locality interfaces utilize NYS Reliability Council Planning Criteria. For the interfaces for each of these Localities, generation and phase angle regulator schedules for the N-1 outage case are developed to maximize the respective Locality import capabilities while maintaining all bulk power system transmission element power flows related to the respective interfaces within Normal ratings (*i.e.*, N-1-0). The NYISO then evaluated NPCC criteria contingencies for the N-1 outage case so that all bulk power system transmission element power flows related to the respective interfaces are within applicable Long Term Emergency (LTE) ratings (*i.e.*, N-1-1).

For the Zone J Locality interface, the transmission security limits use NYS Reliability Council Local Reliability Rule G.1-R1. The G.1-R1 Rule states that "Certain areas of the Con Edison system are designed and operated for the occurrence of a second contingency." Consistent with the G.1-R1 Rule, generation and phase angle regulator schedules for the N-2 outage cases are developed to maximize the Locality import capability while maintaining all bulk power system transmission element power flows related to the Zone J interface within Normal ratings (*i.e.*, N-2-0).

<sup>&</sup>lt;sup>1</sup> On October 5, 2018, FERC issued an Order accepting revisions to the NYISO's Market Services Tariff that became effective October 9, 2018. These changes establish the methodology used to determine LCRs. This method is based upon an economic optimization algorithm to minimize the total cost of capacity for the NYCA at the capacity markets design condition, *New York Independent System Operator, Inc.*, 154 FERC ¶ 61,001 (2018).



## SYSTEM REPRESENTATION AND BASE STUDY ASSUMPTIONS

The following section discusses evaluations performed to identify the transmission capability inputs for the G-J, Zone J, and Zone K Locality interfaces.

The transfer limits provided in this report are based on the forecasted load and generation and phase angle regulator schedule assumptions.

#### **Analysis Tool and System Representation**

The Siemens PTI PSS™E and PowerGEM's Transmission Adequacy and Reliability Assessment "TARA" software packages were used to calculate the thermal limits based on Normal Transfer Criteria defined in the "NYSRC Reliability Rules for Planning and Operating the New York State Power System."

The NYISO developed the system representation from the modified 2021 Summer Operating Study base case. The primary difference between the system representation in the 2021 Summer Operating Study base case and the 2021-2022 TSL base case employed in this analysis related to planned or forced power system outages. The 2021 Summer Operating Study base case included transmission equipment outages that were expected through the Summer 2021 Capability Period. The TSL base case employed in this analysis restored all transmission and generation elements to service, creating an all-equipment-in-service base case. Significant transmission facility changes compared to the 2021 Summer Operating Study base case include:

- Leeds Hurly Ave. 345 kV Smart Wire Project
- Portions of the Segment A Double Circuit Project

The Leeds to Hurley Avenue 345 kV Smart Wire Project consists of the installation of Smart Wires SmartValve technology utilizing a bank design instead of a traditional series capacitor installation. The SmartValve installation will be located at the Hurley Avenue Substation. The SmartValve technology is a modular Static Synchronous Series Compensator (SSSC) that uses variable voltage injection to synthesize a capacitive or inductive reactance.

The Segment A Double Circuit Project modifications that will be in-service for the summer 2022 Capability Period were modeled in-service. These modifications consist of retiring the two Porter – Rotterdam 230 kV #30 and #31 lines. Addition of the new Gordon Road 345 kV substation and Edic – Gordon Road 345 kV, Gordon Road – New Scotland 345 kV and Gordon Road 345/230 kV transformers. Modeling the Rotterdam – New Scotland (13) 115 kV line out-of-service.



#### **Base Case Study Modeling Assumptions**

There are two transmission facilities that are included in the ICAP Locality interface definitions controlled by phase angle regulators. For both the Zone J and Zone K Localities, the Jamaica-Lake Success and the Jamaica- Valley Stream 138kV transmission facilities assume a net flow of 300 MW from the Zone K Locality to the Zone J Locality.

The phase angle regulator schedules used in the base case power flow for this analysis assumed a net flow of 0 MW from Public Service Electric & Gas (PSE&G) to Con Edison via the PAR transformer controlling the Linden – Goethals interconnection and 0 MW on the South Mahwah – Waldwick circuits from Consolidated Edison to PSE&G, controlled by the PARs at Waldwick. For the Summer 2022 Capability Period used in the base case, the NYISO included a 360 MW schedule for the Hopatcong – Ramapo 500 kV (5018) tie from PJM to New York.


The four Ontario – Michigan PARs are modeled in-service and scheduled to a 0 MW transfer. These phase angle regulator schedules are consistent with the scenarios developed in the RFC-NPCC Inter-Regional Reliability Assessment for Summer 2021, and the MMWG Summer 2020 power flow base cases.

The series reactors on the Sprain Brook – East Garden City (Y49) 345 kV, the Farragut – Gowanus (41 and 42) 345 kV, the Packard – Sawyer (77 and 78) 230 kV cables, as well as the E. 179th St. – Hell Gate (15055) 138 kV feeder are in-service in the base case. The series reactors on the Dunwoodie – Mott Haven (71 and 72), the Sprain Brook – W. 49th St. (M51 and M52) 345 kV cables are by-passed. The series capacitors on the Marcy – Coopers Corners (UCC2-41) 345 kV, the Edic – Fraser (EF24-40) 345 kV and the Fraser – Coopers Corners (33) 345 kV cables are in-service in the base case. The Leeds – Hurley Ave. 345 kV static synchronous series compensator is modeled in-service in the base case.

Consistent with NYS Reliability Council Transmission Planning criteria, the TSL base case model utilizes MVA ratings for the transmission elements identified in Appendix A.

## SUMMARY OF RESULTS – THERMAL TRANSFER LIMIT ANALYSIS

- Table 1 Zone K Locality Limit
- Table 2 G-J Locality Limit
- Table 3 Zone J Locality Limit
- Table 4 Comparison of 2022 & 2021 Locality Limits



#### TABLE 1 – Zone K Locality Limit

N-1 Outage applied (Sprain Brook – East Garden City (Y49)					Limit 325 MW (1)	
345 kV) LIMITING ELEMENT		RATING			LIMITING CONTINGENCY	
(1)	Dunwoodie – Shore Road (Y50) 345 kV	@LTE	964 MVA1	L/0	Neptune HVDC (660MW)	
	Note: 1: LIPA rating for Y50 circuit is based on 70 % loss factor and rapid oil circulation.					

## TABLE 2 – G-J Locality Limit

					Limit
N-1	Outage applied (Athens – Pleasan	3425 MW (1)			
	LIMITING ELEMENT RATING			LIMITING CONTINGENCY	
(1)	Leeds – Pleasant Valley (92) 345 kV	@LTE	1538 MVA	L/0	(T:34&44) Dolson – Rock Tavern (DART44) 345 kV Coopers Corners – Middletown TAP (CCRT34) 345 kV Middletown TAP – Rock Tavern (CCRT34) 345 kV Middletown TAP 345/138 kV Transformer

### TABLE 3 – Zone J Locality Limit

		Limit		
N-2 Outages applied (Dunwoodie - Mot & Ravenswood 3(980MW))	t Haven (72) 345 kV	2900 MW (1)		
LIMITING ELEMENT	RATING	LIMITING CONTINGENCY		
(1) Dunwoodie – Mott Haven (71) 345 kV	@NORM 785 MVA	Pre-Contingency Loading		

#### TABLE 4 – Comparison of 2022 & 2021 Locality Limits

<u>Locality</u>	<u>2022 Limit</u>	<u>2021 Limit</u>	<b>Difference</b>
Zone K Locality	325 MW	350 MW	-25 MW
G-J Locality	3425 MW	3400 MW	25 MW
Zone J Locality	2900 MW	3200 MW	-300 MW

# Appendix A – TSL INTERFACE DEFINITIONS

G-J Locality					
Mohawk (Zone E) – Hudson Valley (Zone G)					
Name	Line ID	Voltage (kV)			
Coopers Corners-Dolson Ave*	CCDA42	345			
Middletown-Rock Tavern*	CCRT34	345			
Middletown 345/138	BK 114	345/138			
West Woodbourne 115/69	T152	115/69			
Capital (Zone F) – Hudson Valley (Zone G)					
*Athens-Pleasant Valley	91	345			
*Leeds-Pleasant Valley	92	345			
*Leeds-Hurley Ave.	301	345			
Hudson-Pleasant Valley*	12	115			
Blue Stores E-Pleasant Valley*	13-987	115			
Blue Stores W-Pleasant Valley*	8	115			
*Feura Bush-North Catskill	2	115			

Dunwoodie (Zone I) – NYC (Zone J)		
Name	Line ID	Voltage (kV)
*Dunwoodie-Mott Haven	71	345
*Dunwoodie-Mott Haven	72	345
Sprain Brook-Tremont*	X28	345
*Sprain Brook-West 49 <sup>th</sup> Street	M51	345
*Sprain Brook-West 49 <sup>th</sup> Street	M52	345
*Sprain Brook-Academy	M29	345
*Dunwoodie-Sherman Creek	99031	138
*Dunwoodie-Sherman Creek	99032	138
*Dunwoodie-East 179 <sup>th</sup> Street	99153	138
ong Island (Zone K) – NYC (Zone J)		
*Lake Success-Jamaica	903	138
*Valley Stream-Jamaica	901L M	138

Zone K Locality						
Dunwoodie (Zone I) – Long Island (Zone K)						
Name	Line ID	Voltage (kV)				
*Dunwoodie-Shore Road	Y50	345				
*Sprain Brook-East Garden City	Y49	345				
NYC (Zone J) – Long Island (Zone K)						
Jamaica-Valley Stream*	901L_M	138				
Jamaica-Lake Success*	903	138				

\* indicates the metered end of the circuit